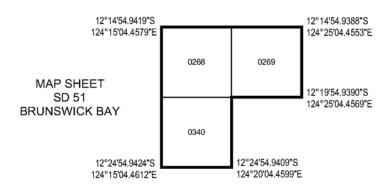
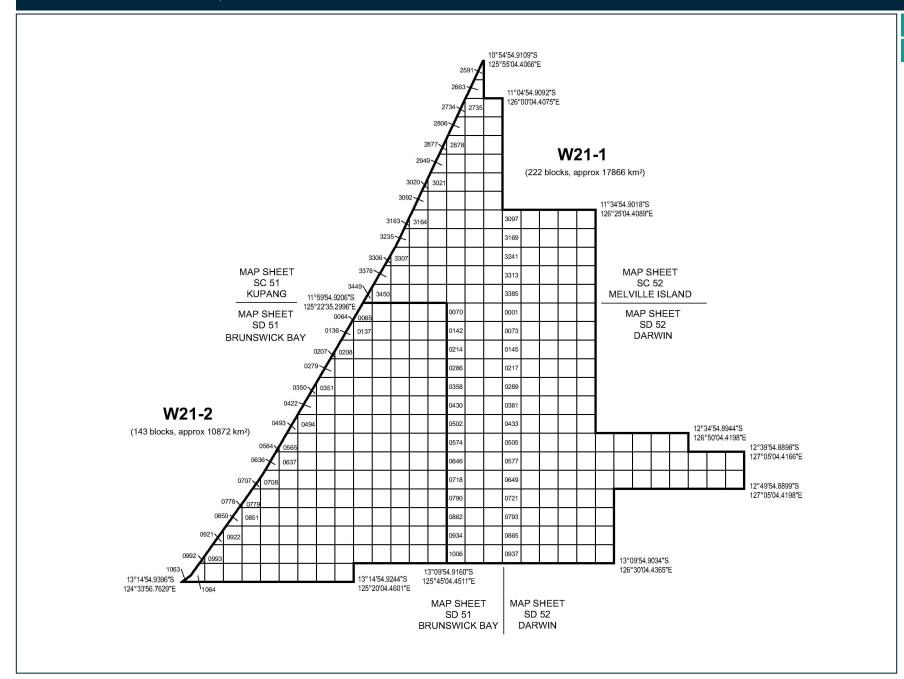
AC21-1

(3 blocks, approx 251 km²)



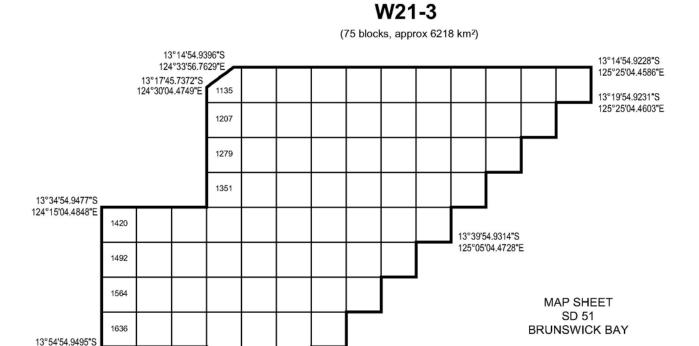
BONAPARTE BASIN | LONDONDERRY HIGH



W21-1

W21-2

124°15'04.4919"E



13°59'54.9412"S

124°45'04.4853"E

13°59'54.9449"S

124°30'04.4897"E