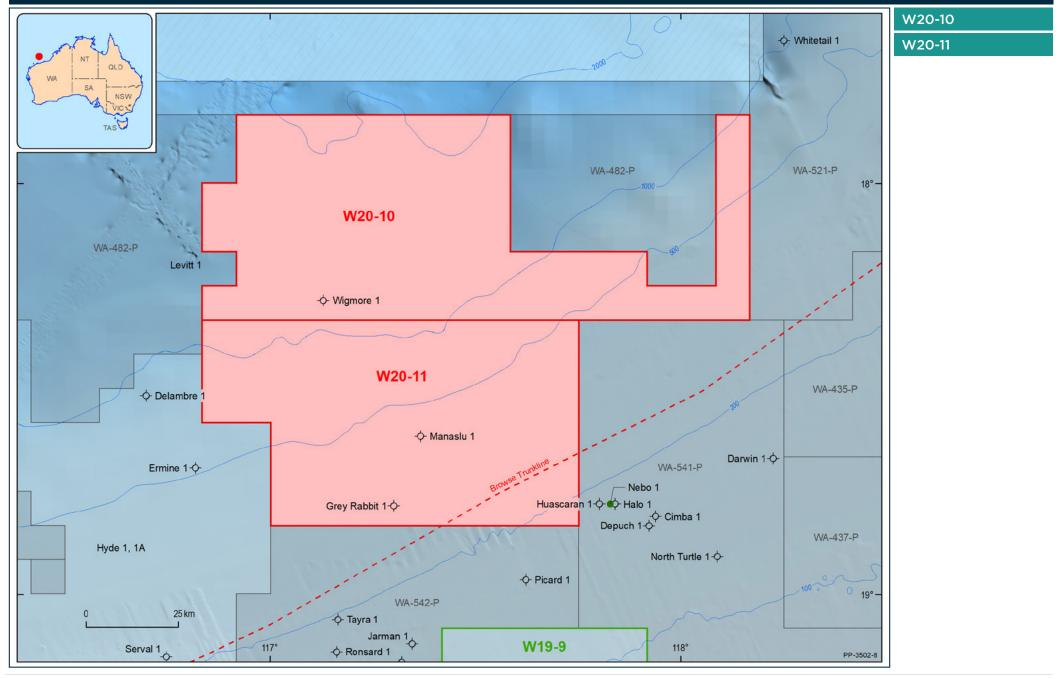
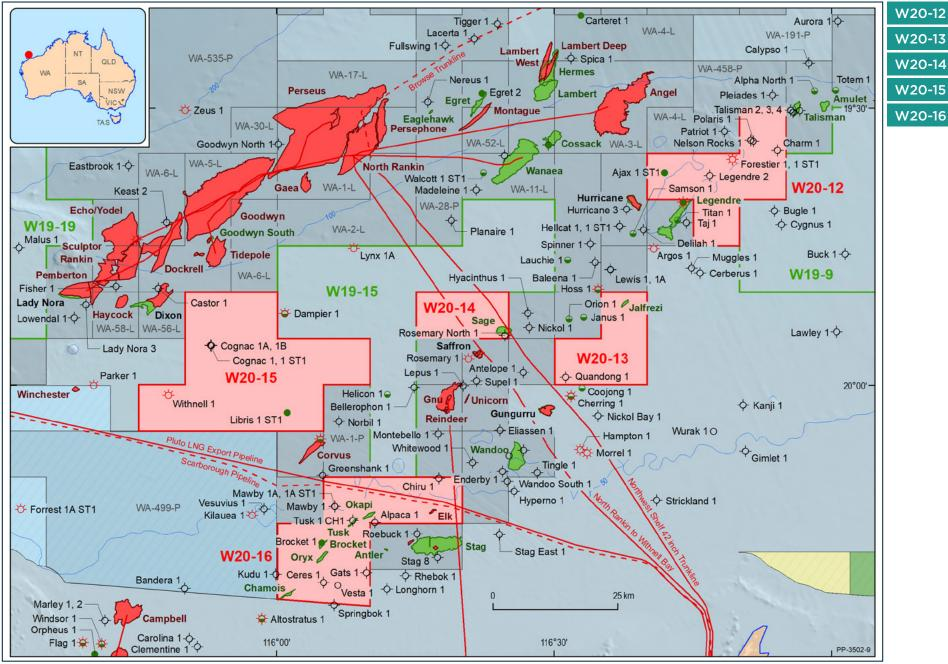
NORTHERN CARNARVON BASIN | BEAGLE SUB-BASIN



OFFSHORE PETROLEUM EXPLORATION ACREAGE RELEASE | AUSTRALIA 2020

NORTHERN CARNARVON BASIN | DAMPIER SUB-BASIN



W20-13 W20-14

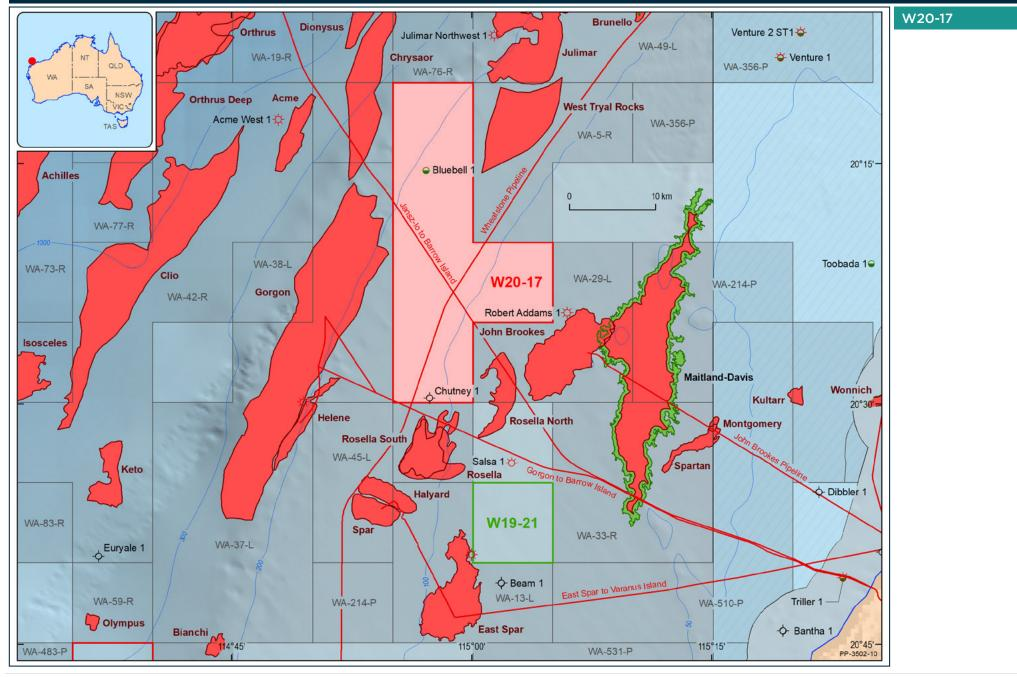
W20-15

W20-16

OFFSHORE PETROLEUM EXPLORATION ACREAGE RELEASE | AUSTRALIA 2020

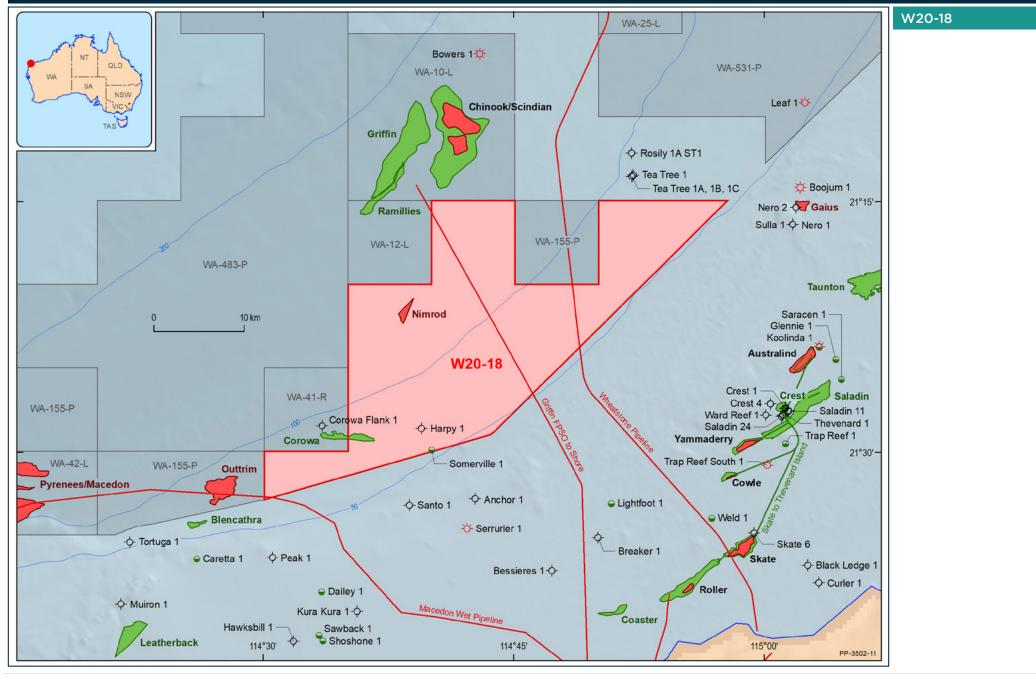
industry.gov.au/2020-acreage-release

NORTHERN CARNARVON BASIN | BARROW SUB-BASIN



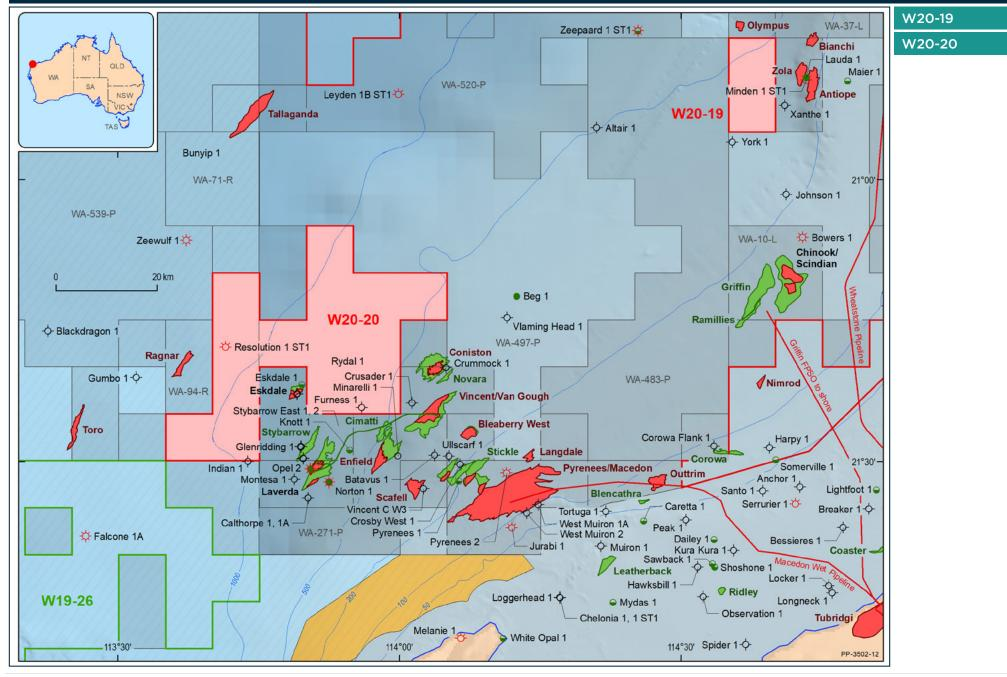
OFFSHORE PETROLEUM EXPLORATION ACREAGE RELEASE | AUSTRALIA 2020

NORTHERN CARNARVON BASIN | BARROW SUB-BASIN



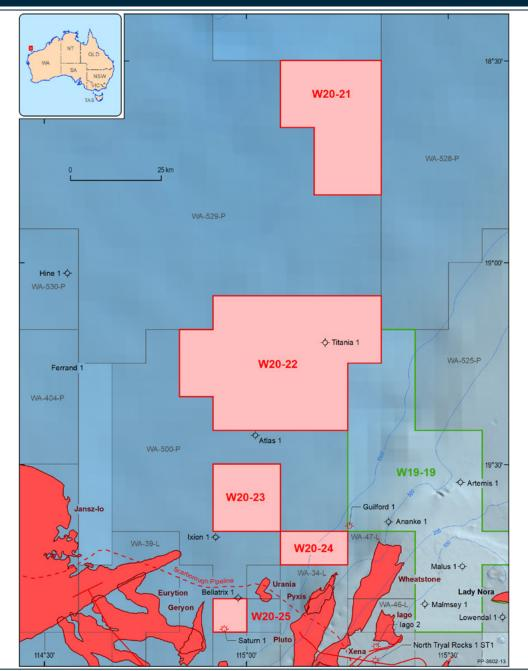
OFFSHORE PETROLEUM EXPLORATION ACREAGE RELEASE | AUSTRALIA 2020

NORTHERN CARNARVON BASIN | EXMOUTH SUB-BASIN



OFFSHORE PETROLEUM EXPLORATION ACREAGE RELEASE | AUSTRALIA 2020

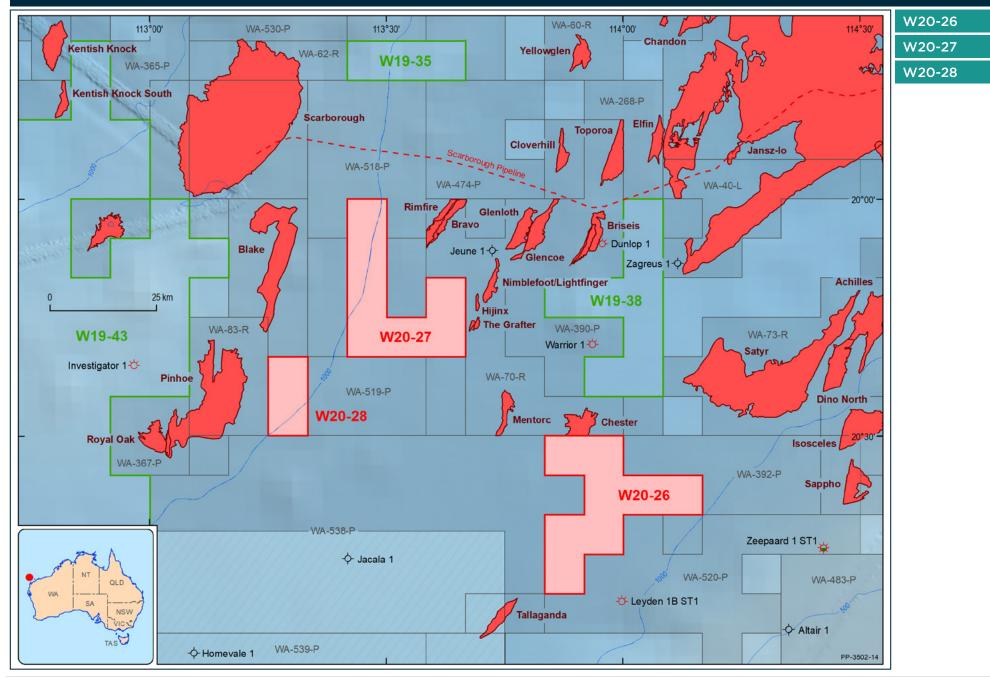
NORTHERN CARNARVON BASIN | EXMOUTH PLATEAU




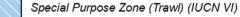
W20-21 W20-22 W20-23 W20-24 W20-25

OFFSHORE PETROLEUM EXPLORATION ACREAGE RELEASE | AUSTRALIA 2020

NORTHERN CARNARVON BASIN | EXMOUTH PLATEAU







Australian International Treaty



Indonesia 1997 Perth Treaty Area of Overlapping Jurisdiction

Oil pipeline Oil pipeline (proposed) Gas pipeline Gas pipeline (proposed) Scheduled area boundary (OPGGSA, 2006) Bathymetry contour (depth in metres) Indonesia Memorandum of Understanding AMB2014 Limit Petroleum exploration well - Oil discovery Petroleum exploration well - Gas discovery Petroleum exploration well - Oil and gas discovery Petroleum exploration well - Oil discovery and gas show Petroleum exploration well - Gas discovery and oil show Petroleum exploration well - Oil show Petroleum exploration well - Gas show Petroleum exploration well - Oil and gas show Petroleum exploration well - Dry hole

D Petroleum exploration well - Not classified